

Efficient, Effective, Responsive

Update on Traffic Implications of Viking Lakes Development Including Vikings Practice Facility

Physical Development Committee of the Whole February 13, 2018

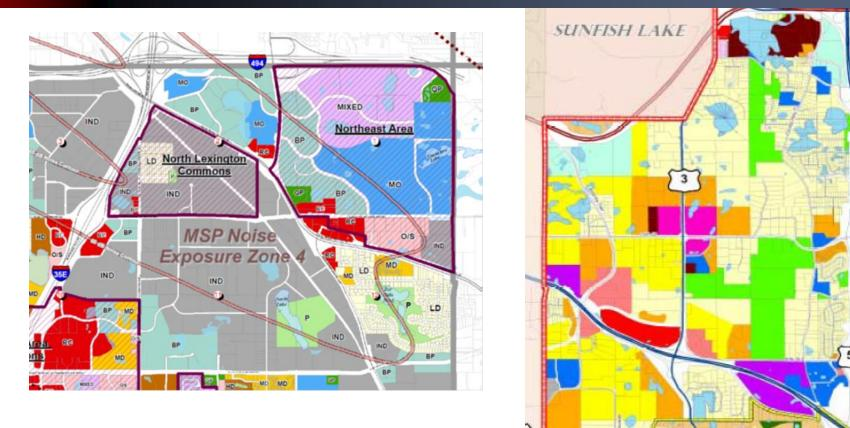
Mark Krebsbach, Transportation Director Brian Sorenson, Assistant County Engineer

Viking Lakes Development Traffic Agenda



- Regional Roadway System Visioning Study (RRSVS)
 - Background, Findings/Recommendations, Implementation
- Viking Lakes Alternative Urban Areawide Review (AUAR)
- Viking Lakes Event Travel Demand Management Plan (ETDMP)
- Mendota Heights Traffic Study
- Next Steps

Regional Roadway System Visioning Study Background



- 2030 Comprehensive Plans
- 4300 Acres of planned development
 - Viking Lakes mixed use development 200 Acres

Regional Roadway System Visioning Study Background

- Multi-Agency Study
 - Minnesota Department of Transportation (MnDOT)
 - Metropolitan Council
 - Federal Highway
 Administration (FHWA)
 - Eagan, Inver Grove Heights, Mendota Heights and Sunfish Lake
 - Public Engagement
- Lead by Dakota County

trips

140,000 additional daily trips
 Viking Lakes up to 40,000

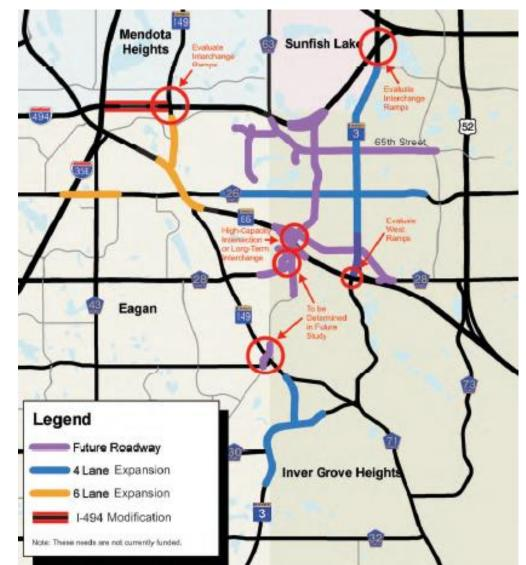


Regional Roadway System Visioning Study Findings

- Largest remaining tract of undeveloped land on the beltway
- Attractive due to proximity to Airport, St Paul/Mpls downtowns, Bloomington strip, MOA
- 60% of the trips involve destinations outside of Eagan, Inver Grove Heights, Mendota Heights, and Sunfish Lake
- Planned growth in Rosemount, Farmington has impacts
- 2030 Comprehensive Plans did not include full buildout of the area (up to additional 74,000 trips) – But RRSVS did
- Without a new interchange on I-494 (Argenta), major capacity issues on TH 55/149, TH 3, and I-494(I-35E to TH 149)

Regional Roadway System Visioning Study Recommendations

- Many improvements across the system to support future growth
- New interchange helps to
 - Balance impacts
 - Address weaving issue on I-494
 - Reduce improvements needed on TH 55/TH 149
- Supporting roadway improvements prior to new interchange



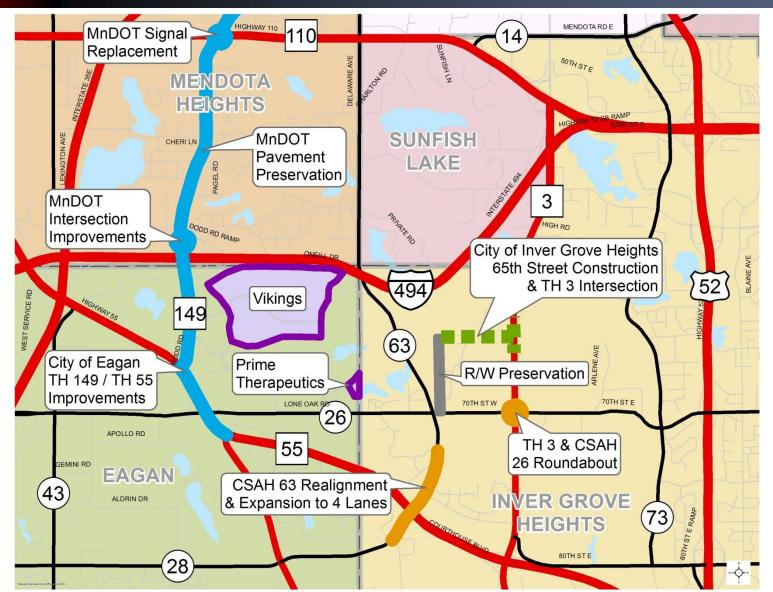
Regional Roadway System Visioning Study Website

- Website: www.co.dakota.mn.us (Search "Visioning" or "Vikings")
- Includes
 - Summary
 - Report
 - Recommendations
 - FAQ's
 - Resolutions
 - Projects resulting from the Study

Dakota	ΔΑΚΟΤΑ CO	VELCOME TO DUNTY, MII UNTY IN WHICH TO L		Se	earch
Government v Home & Prope	erty	Law & Justice 👻	· Health & Family ▽	Environment 🗢	Transportation
		ibraries Parks			
	Maps & Directions De)epartments About	Us Contact Us		
Road Studies	Decional Deciv	vov Custore)	licioning Chur	-1. <i>c</i>	o
Road Studies Current Studies Past Studies	Regional Roadw	5 5	0	5	
Current Studies	In 2009-2010, Dakota Count Metropolitan Council, the Fea Mendota Heights and Sunfish	ty partnered with the deral Highway Admi h Lake to conduct thi	e Minnesota Departmen inistration, and the cities is area transportation sy	t of Transportation s of Eagan, Inver G rstem study in nort	n (MnDOT), the prove Heights, thern Dakota Cour
Current Studies Past Studies County Road 9 Between County Road 60 and Hayes,	In 2009-2010, Dakota Count Metropolitan Council, the Fee Mendota Heights and Sunfish One of the largest remaining northwest Inver Grove Heigh Comprehensive Plans of the t	ty partnered with the deral Highway Admi h Lake to conduct thi undeveloped tracts hts, comprising appro- two cities. Developm	e Minnesota Departmen inistration, and the cities is area transportation sy on the I-494/I-694 beltv oximately 4,300 acres of nent of this 4,300-acre a	t of Transportation s of Eagan, Inver G istem study in nort vay exists today in planned developm rea will generate a	n (MnDOT), the rove Heights, thern Dakota Cour n northeast Eagan a ment based on the an estimated 140,0
Current Studies Past Studies County Road 9 Between County Road 60 and Hayes, Lakeville CSAH 28 Corridor Study (Denmark Avenue to State	In 2009-2010, Dakota Count Metropolitan Council, the Fee Mendota Heights and Sunfish One of the largest remaining northwest Inver Grove Heigh Comprehensive Plans of the t additional daily trips, includin Minnesota Vikings site. In add	ty partnered with the deral Highway Admi h Lake to conduct thi undeveloped tracts thes, comprising appro- two cities. Developming the approximately dition, anticipated gr	e Minnesota Departmen inistration, and the cities is area transportation sy on the I-494/I-694 beltv oximately 4,300 acres of nent of this 4,300-acre ai v 200-acre mixed use dev rowth in Dakota County	t of Transportation s of Eagan, Inver G istem study in nort vay exists today in planned developm rea will generate a velopment associa beyond the immed	n (MnDOT), the rove Heights, thern Dakota Cour n northeast Eagan a ment based on the an estimated 140,0 ated with the diate study area in
Current Studies Past Studies County Road 9 Between County Road 60 and Hayes, Lakeville CSAH 28 Corridor Study (Denmark Avenue to State Highway 149) CSAH 28 & CSAH 63 Argenta	In 2009-2010, Dakota Count Metropolitan Council, the Feo Mendota Heights and Sunfish One of the largest remaining northwest Inver Grove Heigh Comprehensive Plans of the t additional daily trips, includin	ty partnered with the deral Highway Admi h Lake to conduct thi undeveloped tracts thes, comprising appro- two cities. Developming the approximately dition, anticipated gr	e Minnesota Departmen inistration, and the cities is area transportation sy on the I-494/I-694 beltv oximately 4,300 acres of nent of this 4,300-acre ai v 200-acre mixed use dev rowth in Dakota County	t of Transportation s of Eagan, Inver G istem study in nort vay exists today in planned developm rea will generate a velopment associa beyond the immed	n (MnDOT), the rove Heights, thern Dakota Cour n northeast Eagan a ment based on the an estimated 140,0 ated with the diate study area in

RRSVS Implementation Projects Completed or Planned for 2018





RRSVS Implementation Future Projects



- Vikings Parkway/65th Street Connection Planning
- CSAH 26 2 to 4 lane Preliminary Engineering
 - CSAH 26/CSAH 63 Intersection
 - Realignment of CSAH 63 to Arterial alignment
 - Construction 2020?
- Argenta R/W acquisition south of I-494
- I-494/CSAH 63 Interchange Planning
 - Interchange Review Approval, Regional consistency (2014)
 - Sales & Use Tax Eligible (\$75 million)
 - Not currently a regional priority
 - Preliminary engineering 2-4 years?

Viking Lakes Development Traffic Eagan AUAR



- Alternative Urban Areawide Review April 2016
 - 200 acre development site
 - Retail, Office, Hotel, Residential, athletic complex, 10,000 seat stadium
 - Development phased over 15 years
 - Traffic Impact Study
 - AUAR is a living document to be updated every 5 years
- Mitigation Strategies
 - TH 55/Argenta addressed by County project
 - Signal Timing Adjustments Needed for Events
 - Event Travel Demand Management Plan (ETDMP) Needed
 - Traffic monitoring program



Viking Lakes Development Traffic Draft Event Travel Demand Management Plan

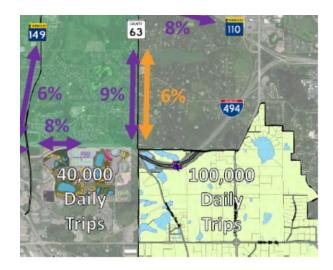


- Event Attendance from 500 21,000
 - 21,000 is Training Camp Saturday
 - Largest weekday attendance is 6,600 (4,000 vehicles)
 - Variety of approaches dependent on event size and timing
 - MnDOT Traffic signal optimization
 - Offsite parking
 - Law enforcement to manage key intersections
 - Traveler communication and signage
- Majority of Traffic uses I-494 to/from TH 149
- Interim approach for CSAH 26/Argenta
- Similar management approach used for outlet mall

Viking Lakes Development Traffic Mendota Heights Traffic Study



- Traffic Study Considered
 - Viking Lakes Development
 - IGH NW Area Development
 - Mendota Plaza / Village Developments
- Similar traffic projections but
 - 10 years added (to 2040)
 - Assumed no Interchange
 - Delaware Avenue
- Issues Identified
 - TH 149 @ TH 110
 - TH 149 @ Wentworth, Marie
 - Argenta Interchange reduces traffic demand on Delaware





Viking Lakes Development Traffic Next Steps



- County/City staff meetings — First meeting 2/8/2018
- Complete ETDMP
- Eagan beginning Traffic Monitoring Program Involving County, MnDOT
 - Regular traffic volume reviews
 - Identify need for improvements & make adjustments to ETDMP
- Board Goal Quarterly updates
- Annual review of improvement needs with CIP
- City comprehensive plan updates
- Dakota County Transportation Plan update
 - Revisit RRSVS findings

Viking Lakes Development Traffic



Efficient, Effective, Responsive

Questions / Discussion