## For information about the Byllesby Dam, contact:

Dakota County: 952-891-7000

Additional information is available at www.dakotacounty.us, search *Byllesby Dam* 






# READ AND KEEP THIS BROCHURE

## **Byllesby Dam Evacuation Plan**

An action plan for residents and visitors in Cannon Falls and the Lake Byllesby area



## **READ AND KEEP THIS BROCHURE**









This brochure is for residents and visitors near the Lake Byllesby Dam area.

Dakota County has owned the dam since 1969 and it has been safely operated for over a century. Responsible ownership means Dakota County, Goodhue County, Cannon Falls Police and other partners maintain a well-rehearsed emergency plan in the unlikely event of a structural failure that could cause rapid flooding downstream.

That plan includes the following direction for people in the Cannon Falls area during a failure of the dam:

## LISTEN

Listen for the special siren indicating a failure at the dam.



## **GET OUT**

Leave your home immediately with only people and pets.



## **GATHER**

Meet at your designated evacuation assembly location.



There are just minutes to evacuate, so only take people and pets with you. Once at the collection point, move to allow others to safely arrive. Law enforcement and first responders will collect your information and provide instructions.

## **ZONE ASSEMBLY LOCATIONS**

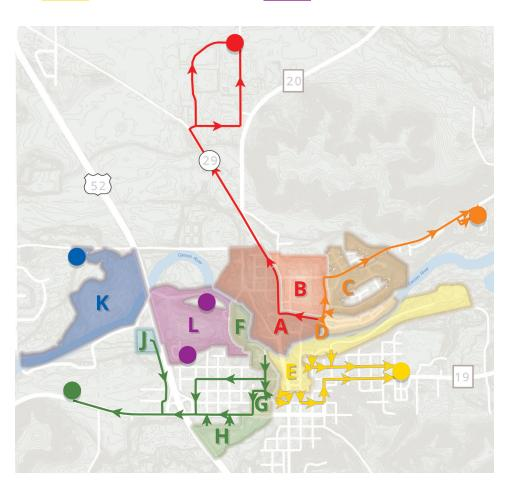
A-B North Park Drive

C-D Sunflower Court

Cannon Falls High School F-G Riverwood Community Church

Cannon Golf Club

Higher Ground



An action plan for residents in Zones A and B of the Byllesby Dam Evacuation Area.



You are receiving this information because you live in an area of Cannon Falls that would need to be evacuated in the unlikely event of a structural failure of the Byllesby Dam that could cause rapid flooding downstream.

Please review the instructions and evacuation map on the back of this brochure.

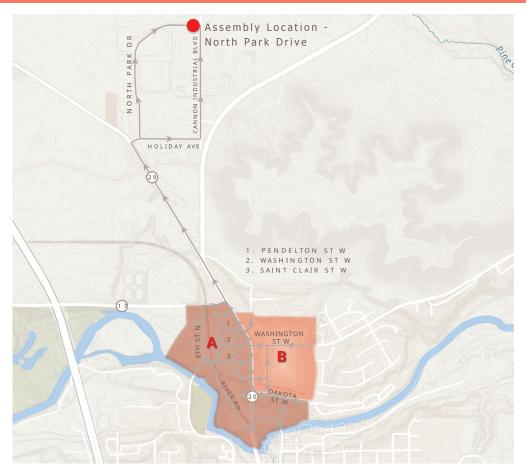








## **EVACUATION ZONES A & B**



### WHAT TO DO:

 In the event of a flood evacuation, Zones A and B will follow the RED evacuation route signs to the collection point located at North Park Drive.



• There are just minutes to evacuate, so only take people and pets with you.



 Once at the collection point, move to allow others to safely arrive. Law enforcement and first responders will collect your information and provide instructions.




PLEASE KEEP THIS BROCHURE IN A CONVENIENT LOCATION IN YOUR HOME

An action plan for residents in Zones C and D of the Byllesby Dam Evacuation Area.



You are receiving this information because you live in an area of Cannon Falls that would need to be evacuated in the unlikely event of a structural failure of the Byllesby Dam that could cause rapid flooding downstream.

Please review the instructions and evacuation map on the back of this brochure.

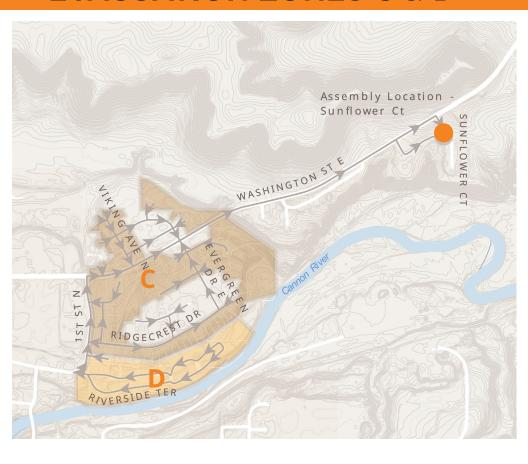








## **EVACUATION ZONES C & D**



## WHAT TO DO:

 In the event of a flood evacuation, Zones C and D will follow the ORANGE evacuation route signs to the collection point located at Sunflower Court.



• There are just minutes to evacuate, so only take people and pets with you.



 Once at the collection point, move to allow others to safely arrive. Law enforcement and first responders will collect your information and provide instructions.




An action plan for residents in Zone E of the Byllesby Dam Evacuation Area.



You are receiving this information because you live in an area of Cannon Falls that would need to be evacuated in the unlikely event of a structural failure of the Byllesby Dam that could cause rapid flooding downstream.

Please review the instructions and evacuation map on the back of this brochure.

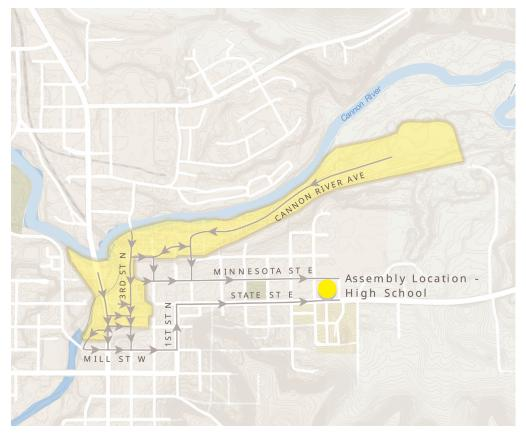








## **EVACUATION ZONE E**



## WHAT TO DO:

• In the event of a flood evacuation, Zone E will follow the YELLOW evacuation route signs to the collection point located at Cannon Falls High School.



• There are just minutes to evacuate, so only take people and pets with you.



 Once at the collection point, move to allow others to safely arrive. Law enforcement and first responders will collect your information and provide instructions.



An action plan for residents in Zones F, G, H & J of the Byllesby Dam Evacuation Area.



You are receiving this information because you live in an area of Cannon Falls that would need to be evacuated in the unlikely event of a structural failure of the Byllesby Dam that could cause rapid flooding downstream.

Please review the instructions and evacuation map on the back of this brochure.

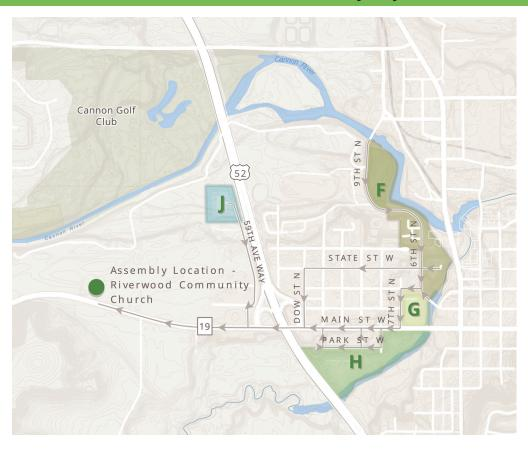








## **EVACUATION ZONES F, G, H & J**



### WHAT TO DO:

 In the event of a flood evacuation, Zones F, G, H & J will follow the GREEN evacuation route signs to the collection point located at Riverwood Community Church.



• There are just minutes to evacuate, so only take people and pets with you.



 Once at the collection point, move to allow others to safely arrive. Law enforcement and first responders will collect your information and provide instructions.



An action plan for residents in Zone K of the Byllesby Dam Evacuation Area.



You are receiving this information because you live in an area of Cannon Falls that would need to be evacuated in the unlikely event of a structural failure of the Byllesby Dam that could cause rapid flooding downstream.

Please review the instructions and evacuation map on the back of this brochure.

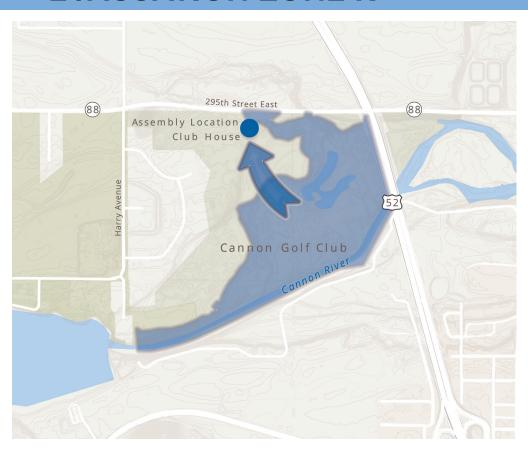








## **EVACUATION ZONE K**



### WHAT TO DO:

 In the event of a flood evacuation, Zone K will follow the BLUE evacuation route signs to the collection point located at Cannon Golf Club.



• There are just minutes to evacuate, so only take people and pets with you.



 Once at the collection point, move to allow others to safely arrive. Law enforcement and first responders will collect your information and provide instructions.



PLEASE KEEP THIS BROCHURE IN A CONVENIENT LOCATION IN YOUR HOME

An action plan for residents in Zone L of the Byllesby Dam Evacuation Area.



You are receiving this information because you live in an area of Cannon Falls that would need to be evacuated in the unlikely event of a structural failure of the Byllesby Dam that could cause rapid flooding downstream.

Please review the instructions and evacuation map on the back of this brochure.

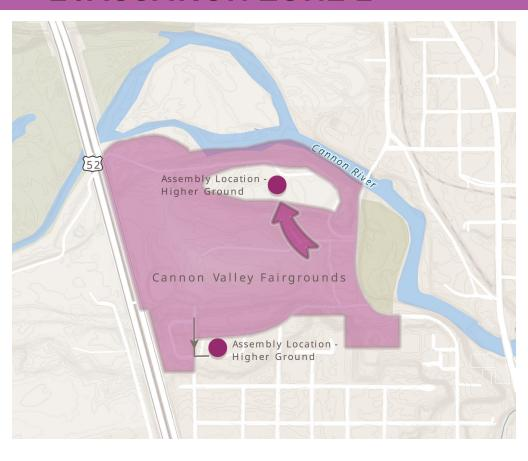








## **EVACUATION ZONE L**



## WHAT TO DO:

• In the event of a flood evacuation, Zone L will follow the **PURPLE** evacuation route signs to the collection points located at **Higher Ground**.



• There are just minutes to evacuate, so only take people and pets with you.



 Once at the collection points, move to allow others to safely arrive. Law enforcement and first responders will collect your information and provide instructions.

