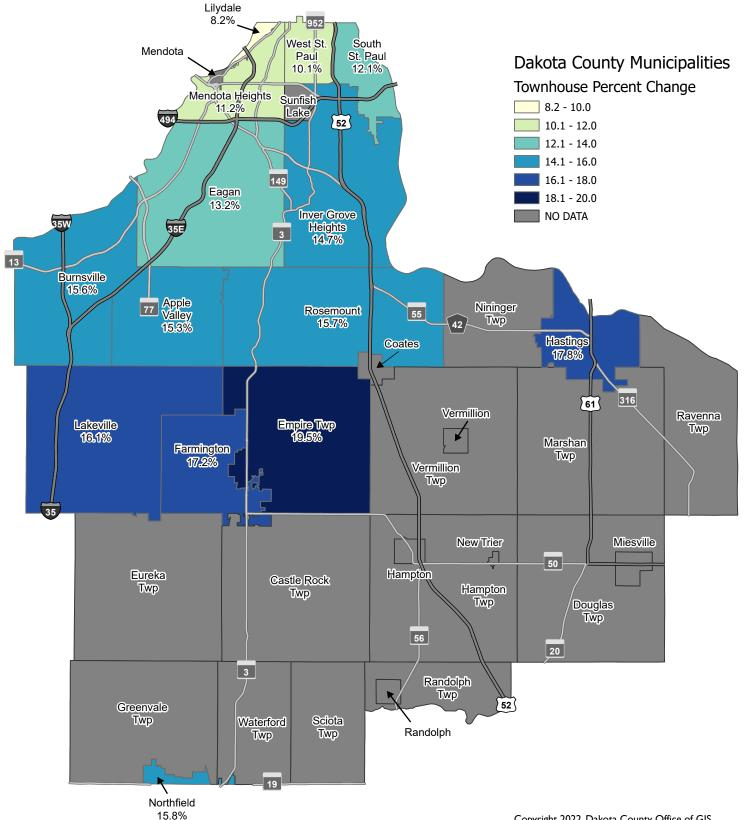
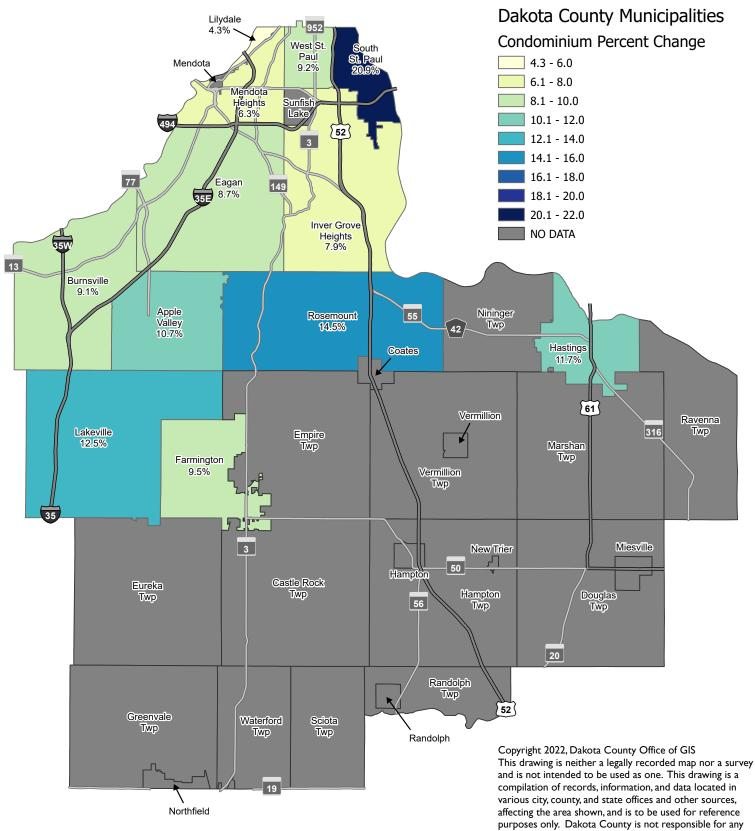


## 2022 Median Townhouse Estimated Market Value Percentage Change



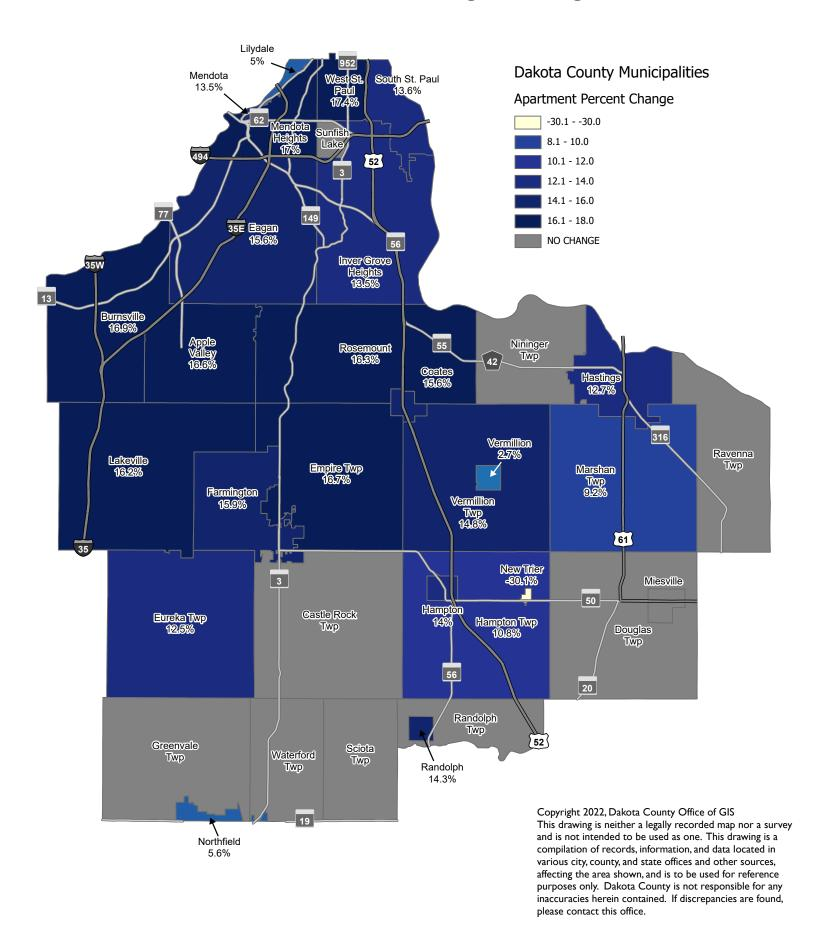
Copyright 2022, Dakota County Office of GIS This drawing is neither a legally recorded map nor a survey and is not intended to be used as one. This drawing is a compilation of records, information, and data located in various city, county, and state offices and other sources, affecting the area shown, and is to be used for reference purposes only. Dakota County is not responsible for any inaccuracies herein contained. If discrepancies are found, please contact this office.

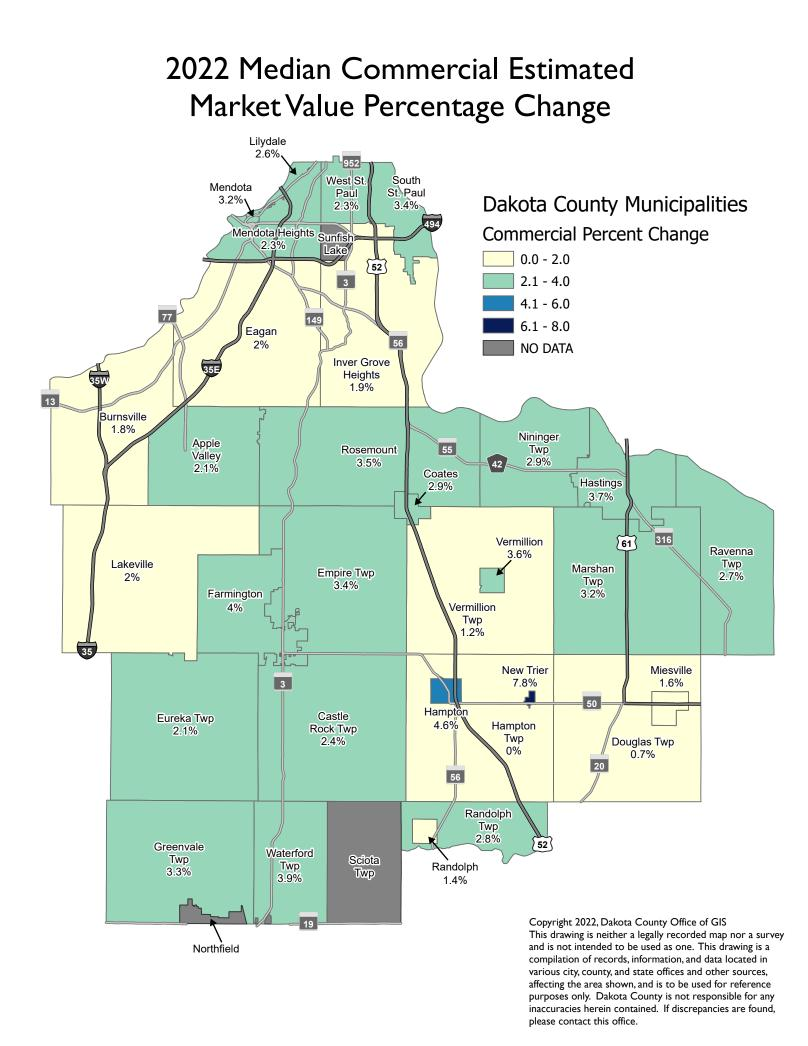
## 2022 Median Condominium Estimated Market Value Percentage Change



affecting the area shown, and is to be used for reference purposes only. Dakota County is not responsible for any inaccuracies herein contained. If discrepancies are found, please contact this office.

## 2022 Median Apartment Estimated Market Value Percentage Change





## 2022 Median Industrial Estimated Market Value Percentage Change

